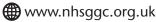
Directions to the Queen Elizabeth University Hospital and the Royal Hospital for Children

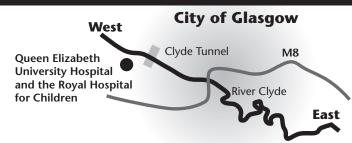


1345 Govan Road Glasgow, G51 4TF

Queen Elizabeth University Hospital

Telephone: 0141 201 1100 The Royal Hospital for Children Telephone: 0141 201 0000





By Car

From the East or West of the City

M8 motorway to Junction 25. Follow signs for Clyde Tunnel (A739) for 3/4 mile. Then follow signs for hospital. There are two entrances. Please see the map overleaf.

From north of the River Clyde

Go through the Clyde Tunnel (A739) and follow the signs for the hospital.



Car Parking

There are drop off and pick up bays in the hospital grounds for main department entrances. Patient and visitor parking is available, but car parks and surrounding areas are often busy, so please consider other travel options such as the bus or train, if they are a suitable alternative. Car parking is free but there is a 4 hour maximum stay. Car Park attendants are available to provide advice if required.

Disabled Parking

A number of disabled parking bays are available on the campus. Please display your Blue Badge.

A Patient and Visitor Transfer Vehicle service is available Monday to Friday. A number of disabled parking bays are available on the campus. Please display your Blue Badge. The Transfer Vehicle service covers all buildings in the campus. Please use the designated call points located on the ground floor of the P1 and P2 car parks. The hospital reception staff can also request this service.

By Bus to Arrivals Square in the hospital grounds			
First Glasgow (exact fare only buses)		Colchri	
8	Parkhead - Dennistoun - Balornock - Springburn - Maryhill - Partick - Queen Elizabeth University Hospital	25	Silverburn - Cardonald College - Hospital
		McGill's	
34	Castlemilk – Battlefield – Cardonald – Hospital – Govan Bus Station.	17	Foxbar - Royal Alexandra Hospital - Paisley - QEUH
77	Hospital Connect - Buchanan Bus Station - Partick - Hospital - Braehead - Airport	23, 23A	Erskine - Braehead - Hospital - City Centre
189, 190	Glasgow Inner Circle (evening only)	Stagecoach	
16	Blairdardie – Anniesland – Partick – Hospital	X19	Fastlink: Easterhouse - Glasgow Royal Infirmary - Hospital

Buses through the hospital grounds

First Glasgow (exact fare only buses)

Partick – Springburn – Parkhead – Shawlands – Govan – Braehead

This information is accurate at July 2022. For more information on public transport, please contact Traveline on 0871 200 22 33, visit www.travelinescotland.com or download their free app.

₹ 6 By Rail or Subway to Hospitals

Govan Subway Station: A 25 minute walk to Govan Road entrance (just over 1 mile). Buses to the hospital are First 34, 90, McGills 23, 23A and Stagecoach X19. Local taxis also available.

Cardonald Station: A 25 minute walk to Langlands Drive entrance (just over 1 mile). Buses to the hospital are First 34; McGills 17 and Colchri 25.

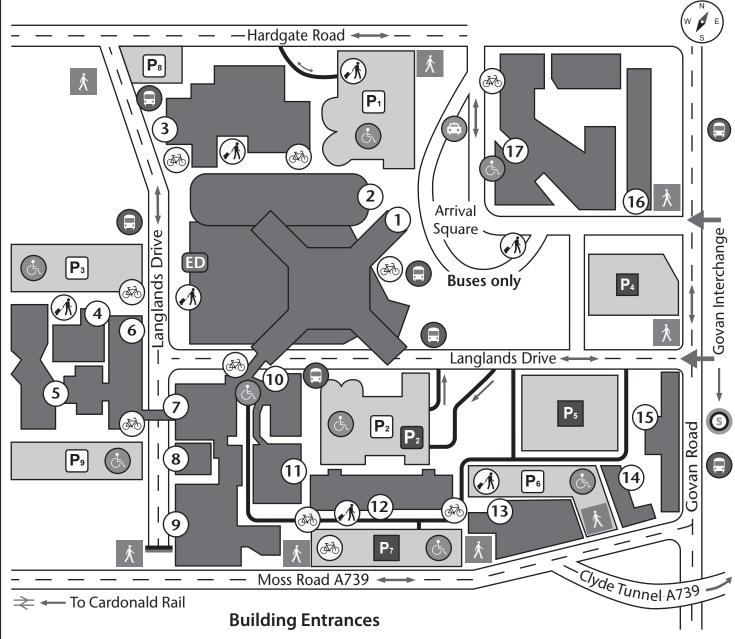


→ By Air

Glasgow Airport is 5 miles west of the hospital. Take M8 for Glasgow to Junction 25. Follow car directions above. The First Glasgow 77 Hospital Connect bus goes to Arrivals Square.

Queen Elizabeth University Hospital





- P Patient Parking
- P Staff Parking
- (S) Cycle Parking
- Taxi
- Bus
- **(** Disabled Parking
- Pick up/Drop Off
- † Pedestrian entrance
- ED Emergency Department
- Non Smoking Hospital

- Queen Elizabeth University Hospital
- (2) Royal Hospital for Children
- (3) Maternity and Gynaecology
- 4 Physically Disabled Rehabilitation Unit
- 5 Langlands Unit/ Medicine for the Elderly
- (6) Neurology Block
- (7) Institute of Neurological Science
- (8) Imaging Centre of Excellence
- (9) Queen Elizabeth Spinal Injuries

- Teaching & Learning
 Centre
- (11) Office Block
- (12) Central Medical Block
- 13) WestMarc
- (14) Podiatry
- (15) Ronald McDonald House
- 16) The Energy Centre
- (17) Laboratories, Facilities and Mortuary

MI . 205563 v1 0